

Memorandum

To: Planning Commission Members

From: Elizabeth J Corwin, PE, AICP; Planning Director

Date: March 21, 2024

Re: URSA 24-01

Special Approval for Gas Station URSA 24-01

Vacant N. Milford Rd PIN 11-15-326-017

You are asked to consider an application for Special Approval of Land Use to allow a gas station on vacant property on the NE Corner of N. Milford and Wardlow Road. This property was rezoned to C-1, Local Commercial Zoning District in 2021, although the Planning Commission recommended denial of the request. The applicant has provided a conceptual plan for the use approval only. The site plan will follow as a separate application if the use is approved by the Township Board.

For a Special Approval of Land Use for a gas station, the applicant must satisfy the required standards of approval in Section 6.03H. In general, the standards require the Planning Commission to consider whether the use is consistent with the Master Plan and protects the health, safety and welfare of the residents. This includes an analysis of the traffic patterns and potential negative impacts to the neighbors from light, dust, noise and other factors arising from use of the site as proposed.

Neighboring properties include a strip commercial center to the south, industrially zoned properties and the Apollo Center to the west, vacant office services zoned property to the north and 1.5 acre zoned residential properties on the west side of the CSX Railroad

ROW which abuts the parcel.

As a corner lot, the site is burdened with two front yards and a rear yard. The applicant has demonstrated through his concept plan that a 4500 square foot convenience store and pumps with canopy could fit

Warm inside. Great outdoors.



URSA 24-01 March 21, 2024 Raouf Gas Station p. 2

within the building envelope, leaving room for site circulation and parking. The concept plan also shows reasonable location for stormwater detention, septic and well, which respect required isolation distances. These systems would clearly require approval of outside agencies and engineering review.

You are not asked to review the site plan in detail at this time, although it is appropriate to point out issues that should be addressed in a future site plan. Appropriate considerations in a Special Permit Use Permit include hours of operation, traffic impacts, buffering requirements, if any, between this use and the residential property to the east. Any motions that you make should refer back to findings relative to the Standards of Approval.

The Planning Commission is a recommending body. The proposal will pass with your recommendation to the Board of Trustees for a final decision.



PUBLIC HEARING CHARTER TOWNSHIP OF HIGHLAND PLANNING COMMISSION March 21, 2024 7:30 P.M.

NOTICE IS HEREBY GIVEN that a public hearing will be held at the Highland Township Hall Auditorium, 205 N. John St. on Thursday, March 21, 2023, at 7:30 p.m.

Notice is further given that all interested parties are invited to review the request and offer comment through the internet or mail. The application may be viewed at http:\\highlandtwp.net under the Planning Commission tab. Comment may be submitted to planning@highlandtwp.org, mailed to the Township offices or dropped in our secure drop box at the Township Offices, 205 N. John St. If you have any questions, please call 248-887-3791, ext. 2.

TO CONSIDER:

Request for Use Requiring Special Approval submitted by applicant and property owner Sarmed Raouf

REQUEST:

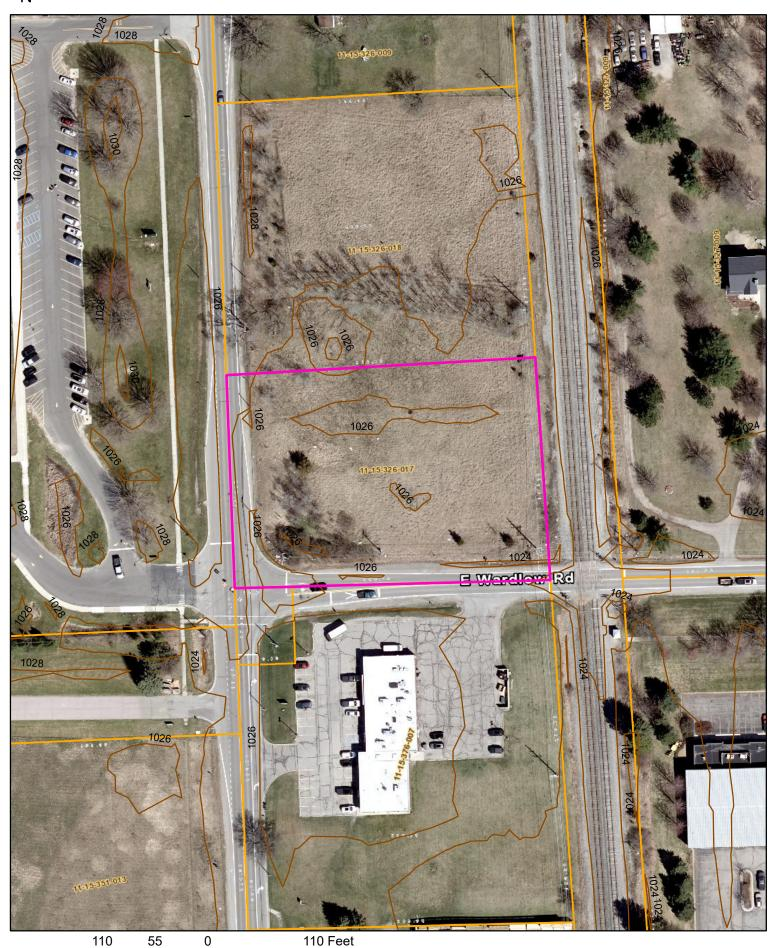
Section 4.10. Local Commercial District (C-1) Subsection C.09 Gas Station and Article 6, Special Land Use Procedures and Standards.

LOCATION: Parcel 11-15-326-017 Vacant N Milford Rd

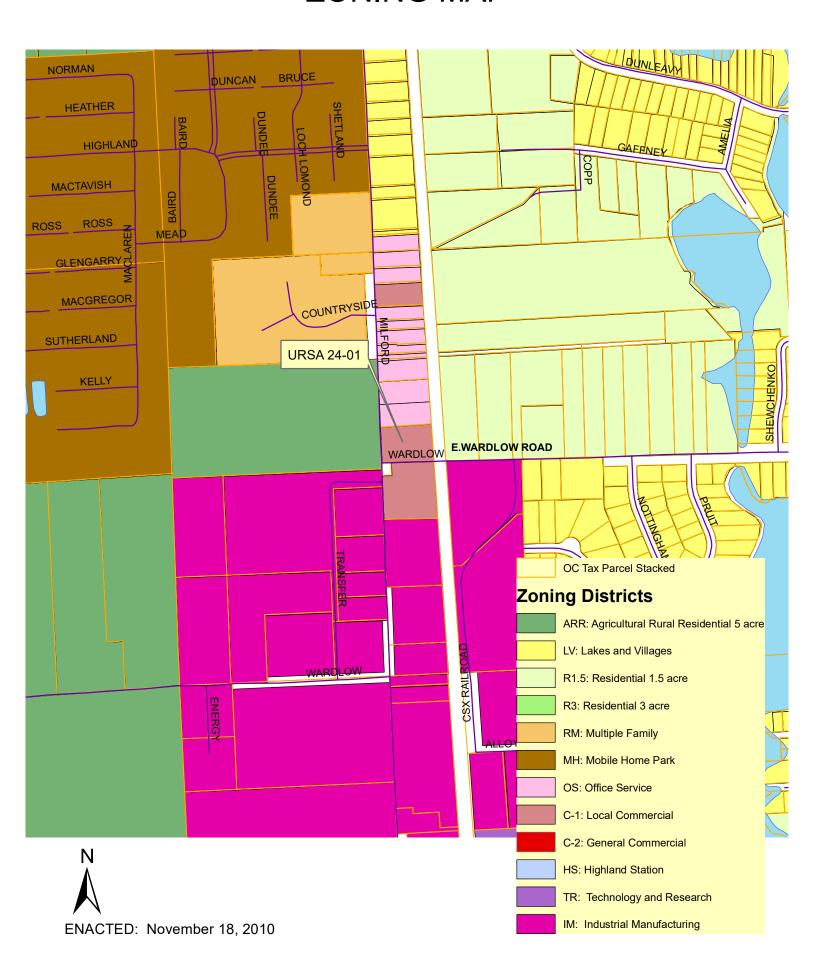


Grant Charlick, Acting Chairman Highland Township Planning Commission

(Publish: February 29, 2024)



CHARTER TOWNSHIP OF HIGHLAND ZONING MAP



CHARTER TOWNSHIP OF HIGHLAND



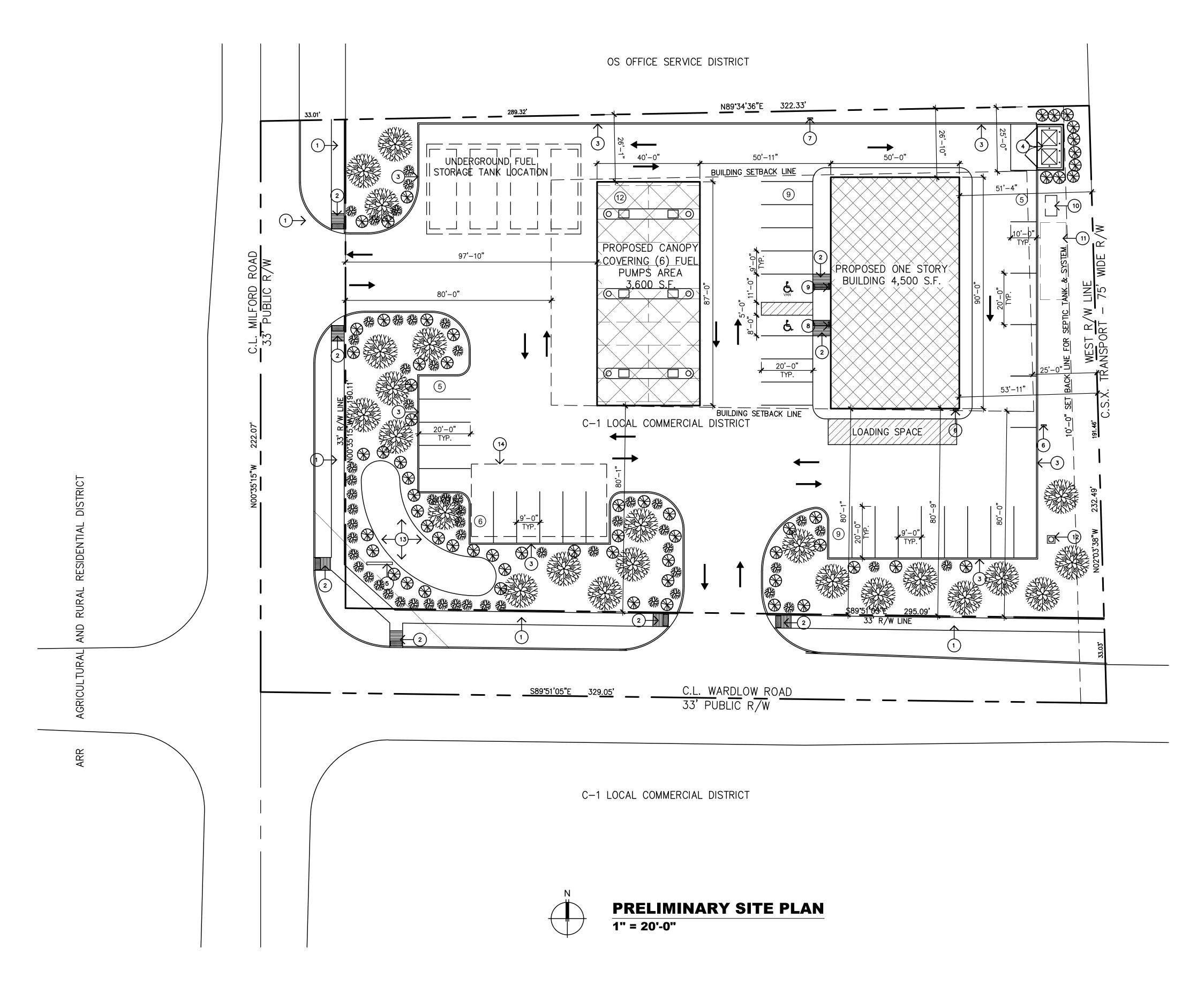
Site Plan Review
Rezoning
Use Requiring Special Approval
☐ Land Division
☐ Land Division & Combination
☐ Road Profile
☐ Other

PLAN REVIEW APPLICATION Highland Township Planning Department, 205 N. John Street, Highland Michigan 48357 (248) 887-3791 Ext. 2 Escrow: #25 00 Case Number: Date filed: NOTICE TO APPLICANT AND OWNER BY SIGNING THIS APPLICATION, THE APPLICANT AND OWNER ACKNOWLEDGE ONE OR THE OTHER OR BOTH ARE RESPONSIBLE FOR ALL APPLICATION AND CONSULTANT FEES THAT ARISE OUT OF THE REVIEW OF THIS REQUEST THE OWNER ALSO AUTHORIZES THE TOWNSHIP TO PLACE A SIGN ON THE PROPERTY, IF NECESSARY, TO INFORM THE PUBLIC OF THE PENDING MATTER BEING REQUESTED. REQUIRED COPIES OF PLANS INITIAL REVIEW: 3 HARD COPIES OF PLANS AND .PDF COPY OF PLANS CONSULTANTS REVIEW OF APPROVED PLANS SUBJECT TO CONDITIONS: 5 COPIES APPLICANT AND PROPERTY OWNER INFORMATION (City) Property Owner Address: (State) PROPERTY INFORMATION Address or Adjacent Streets: SW 1/4, SEC. 15, T.3N, R.7E, HIGHLAND TWP., OAKLAND COUNTY Lot Area: 74,000 S.F. Lot Width: 222.07 FEET Lot Depth: 322.33 FEET Tax Identification Number(s) (Sidwell): 11-15-326-017 PROJECT INFORMATION Project Name: Current Zoning: C-1 Existing Use: VACANT Proposed Use: MERCANTILE (GAS STATION) Proposed Zoning: C-1 OWNER <u>APPLICAN</u>T SIGNATURE NAME: 2024 before me, a Notary Public, On the May of Fe 9 L before me, a Notary Public, personally appeared the above named person whose signature personally appeared the above named person whose signature appears above, and who executed the foregoing instrument, and he/she acknowledged to me that he/she executed the same JENNIFER BOSH JENNIFER BOS Hove, and who executed the foregoing instrument, and NOTARY PUBLIC - STATE/OF: MICHIGANI o me that he/she executed the same. NOTARY PUBLIC - STATE OF MICHIGAN COUNTY OF OAKLAND **COUNTY OF OAKLAND** My Commission Expires 1964 149 12025 Acting in the County of Oakland State Of Michigan County Of Oakland Commission Expires June 16, 2025 Acting in the County of Oakland Notary Public: Notary Public:

• If there are Co-Applicants and/or Co-Owners associated with this property(ies) to be acted upon, please submit a Notarized Co-Applicant's and/or Co-owner's "Interest in Property Certificate" with this application. The person signing this cover sheet will be considered the official designee for the group and all correspondence will be addressed to this person.

• A notarized letter giving the Applicant authorization to represent the Owner is also permitted in lieu of a signature on this application. The person signing this cover sheet, however, will be considered the official designee for the Owner and all correspondence will be addressed to this person.

Rev. - 01/10/2019



GENERAL NOTES:

- A. ALL LIGHTING ON THE SITE SHALL BE SHIELDED AND NOT ENCROACH UPON ABUTTING PROPERTIES OR RIGHT-OF-WAYS. ALL GLARE SHALL BE ELIMINATED FROM ALL LIGHT FIXTURES. UPWARD DIRECTED LIGHTING SHALL NOT BE PERMITTED.
- B. ALL LANDSCAPE AREAS SHALL BE AUTOMATICALLY IRRIGATED.

PROJECT LOCATION: SW 1/4, SEC. 15, T.3N, R.7E, HIGHLAND TWP., OAKLAND COUNTY TAX ID NUMBER: 11-15-326-017

BUILDING DATA: REFERENCE [MICHIGAN BUILDING CODE-2015 (MBC-2015)]

M - MERCANTILE (GAS STATION) PROPOSED USE GROUP

= 4,500 S.F. TOTAL FLOOR AREA = 4,500 S.F.

BUILDING FOOTPRINT

BUILDING HEIGHT = 20 FEET - ONE STORY

MERCANTILE AREA / 60 + STORAGE AND STOCK / 300 OCCUPANCY LOAD (O.L.) =

2250 / 60 + 2250 / 300 = 38 + 8 = 46

SITE & BUILDING DATA: (REFERENCE HIGHLAND TOWNSHIP ZONING ORDINANCE)

C-1 (LOCAL COMMERCIAL DISTRICT) ZONING

TOTAL SITE AREA : 74000 S.F. (1.7 ACRES)

BUILDING AREA, PLACEMENT, HEIGHT AND TYPOLOGY (REQUIREMENTS BY HIGHLAND TOWNSHIP ZONING ORDINANCE)

(NEQUINEMENTO DI HIGHEAI	(REQUIREMENTS BY HIGHLAND TOWNSHIP ZONING ORDINANCE)			
STANDARD	REQUIRED (ZONING)	EXISTING / PROPOSED		
LOT SIZE LOT WIDTH	30,000 S.F. (MINIMUM) 120 FEET (MINIMUM)	74,000 S.F. 222.07 FEET		
BUILDING HEIGHT	2 STORIES (MAXIMUM) 25 FEET (MAXIMUM)	ONE STORY 20 FEET		
LOT COVERAGE	30% OF THE LOT (MAXIMUM)	BUILDING: 6.9% OF THE LOT CANOPY: 4.9% OF THE LOT TOTAL: 11.8% OF THE LOT		
FRONT YARD SETBACK	80'-0" (MINIMUM)	CORNER LOT: 97'-10" AT MILFORD ROAD 80'-1" AT WARDLOW ROAD		
SIDE YARD SETBACK	LEAST 20'-0" (MINIMUM) TOTAL 50'-0" (MINIMUM)	26'-1" MINIMUM PROVIDED		

OFF STREET PARKING CALCULATION:

VEHICLE GAS FILLING STATION = 1 / 125 S.F. OF NET FLOOR AREA + 2 / FUELING STATION

TOTAL PARKING SPACES REQUIRED = 4500/125+12 = 48

TOTAL PARKING SPACES PROVIDED = 48 (INCLUDING 2 ACCESSIBLE PARKING SPACES)

LOADING REQUIREMENT:

ONE SPACE (10'x50' WITH 14' MIN. HEIGHT CLEARANCE) REQUIRED ONE SPACE (10'x50' WITH UNLIMITED HEIGHT CLEARANCE) PROVIDED

LANDSCAPE REQUIREMENTS:

PARKING LOT LANDSCAPE 1 TREE & 3 SHRUBS / 8 PARKING SPACES

48 / 8 = 6 TREE REQUIRED 48 / 8 x 3 = 18 SHRUBS REQUIRED

PARKING LOT LANDSCAPE: 6 TREES & 18 SHRUBS PROVIDED

GREENBELT 1 DECIDUOUS TREE / 30 LINEAL FEET

MILFORD ROAD = 190 FEET / 30 = 7 TREES REQUIRED, 7 TREES PROVIDED

WARDLOW ROAD= 296 FEET / 30 = 10 TREES REQUIRED, 10 TREES PROVIDED






DRAWING NOTES:

- CONCRETE WALK WAY. ADA ACCESSIBLE CURB RAMP.
- 3. 6" CONCRETE CURB.
- 4. TRASH RECEPTACLE ENCLOSURE. PROPOSED PYLON SIGN LOCATION.
- 6. TRAFFIC SIGN LOCATION (DO NOT ENTER).
- 7. TRAFFIC SIGN LOCATION (ONE WAY).
- 8. BARRIER FREE PARKING SIGN LOCATION. 9. VAN ACCESSIBLE BARRIER FREE PARKING SIGN LOCATION.
- 10. PROPOSED SEPTIC TANK LOCATION.
- 11. PROPOSED SEPTIC FIELD LOCATION. 12. PROPOSED WATER WELL LOCATION.
- 13. PROPOSED RETENTION/DETENTION POND LOCATION.
- 14. UNDERGROUND RETENTION/DETENTION SYSTEM LOCATION, INCASE A POND IS NOT FEASIBLE.

OWNER REVIEW	01/15/2024
ISSUED FOR	DATE


PRELIMINARY SITE PLAN

VEHICLE GAS FILLING STATION SERMED RAOUF 1870 N. MILFORD ROAD





6340 PEACOCK DRIVE TROY, MI 48085 T: 248-291-5168 (O) 248-521-0961 (C) E: turkarchitects@gmail.com



SP-01

PUBLIC COMMNET

URSA 24-01 Raouf Gas Station

asweidan@aisconsulting.biz Planning Shared Mailbox Mon, Mar 18, 2024, 3:07 PM

Dear All,

My name is Ala Sweidan and I am writing in opposition to this proposal. I am the owner of the land lot that is adjacent to the north to this proposed lot. My concern stems from the environmental hazard that a gas station could cause to the land and the water in the area. Further more water runoff is a huge problem and I did not see sufficient or any water retention solution.

While potentially I may benefit economically from the approval of this proposal I believe that the environmental hardship that may be caused outweigh any economical benefit.

Warmest Regards,

Ala M Sweidan, MBA. CCDM. MS President AlS Consulting, LLC Phone: 301-318-4296